KIEWIT DUFFERIN MIDTOWN PARTNERSHIP HIGHWAY 417 FROM ISLAND PARK DRIVE TO KENT STREET MTO CONTRACT NO. GC 2020-4075



NOTICE OF CONSTRUCTION

HIGHWAY 417 FULL CLOSURE - PERCY STREET BRIDGE REPLACEMENT

Closure of Highway 417 eastbound and westbound lanes, Carling Ave. eastbound on-ramp, Parkdale Ave. eastbound on-ramp, Maitland Ave. eastbound on-ramp, O'Connor westbound on-ramp, Lyon St. N westbound on-ramp (remain closed).

Distribution Date: October 6th, 2023

Kiewit Dufferin Midtown Partnership (KDMP) has been retained by the Ontario Ministry of Transportation to replace the Percy Street bridge on Highway 417 / Ottawa Queensway. To facilitate this work, KDMP will be required to implement traffic control staging on Highway 417 and City streets. It is KDMP's intent to keep an open and upfront communication channel with all residents and affected agencies. To that end, please see the below information providing further details regarding road closures and the affected area.

WHEN: Highway 417 eastbound and westbound lanes - (Full Closure to all vehicular traffic – Follow

Detour (Figure 1 Figure 2)

Anticipated Start Date: Thursday October 19, 2023 @ 8:00PM Anticipated End Date: Tuesday October 24, 2023 @ 6:00AM

Highway 417 eastbound on-ramps (Full Closure to all vehicular traffic – Follow Detour (Figure 1 Figure 2):

- Carling Ave on-ramp
- Parkdale Ave on-ramp
- Maitland Ave on-ramp

Anticipated Start Date: Thursday October 19, 2023 @ 8:00PM Anticipated End Date: Tuesday October 24, 2023 @ 6:00AM

HWY 417 westbound on-ramps (Full Closure to all vehicular traffic – Follow Detour (Figure 1 Figure 2):

- O'Connor Street on-ramp
- Lyon Street North on-ramp (already closed)

Anticipated Start Date: Thursday October 19, 2023 @ 8:00PM Anticipated End Date: Tuesday October 24, 2023 @ 6:00AM

KIEWIT DUFFERIN MIDTOWN PARTNERSHIP HIGHWAY 417 FROM ISLAND PARK DRIVE TO KENT STREET MTO CONTRACT NO. GC 2020-4075



Percy St. between Catherine Ave. and Chamberlain Ave. (Full Closure to all vehicular traffic including cycling and pedestrians – Follow Detour (Figure 3 Figure 4)

Anticipated Start Date: Currently Closed

Anticipated Open to Pedestrians and Cyclists Date: Monday November 6, 2023 @ 7:00AM

Chamberlain Ave. between Percy St. and Bronson Ave. (Full Closure to all vehicular traffic including cycling and pedestrians – Follow Detour (Figure 5)

Anticipated Start Date: Sunday October 15, 2023 @ 6:00PM

Anticipated End Date: Wednesday November 1, 2023 @ 11:59PM

WHY: To facilitate the access for construction including but not limited to, replacement of the existing

bridge on Highway 417 as well as repairs to the existing infrastructure and tie-in points.

WHERE: Construction Activities will be taking place in the following locations:

- HWY 417 eastbound lanes Carling Ave to Metcalfe Street
- HWY 417 westbound lanes Metcalfe Street to Bronson Avenue
- Percy Street Catherine Street to Chamberlain Avenue
- Chamberlain Avenue Bronson Avenue to Glendale Avenue
- Imperial Street Renfrew Avenue to Chamberlain Avenue

CLOSURE DETOUR MAPS

All detour maps are available on the following pages.

CONTACT US

For any questions, please contact Robyn Gould, Morrison Hershfield Contract Administrator at (613)-809-5028 or by email at rgould@morrisonhershfield.com

Stay up to date on the project by visiting http://hwy417bridgereplacements.ca/

Terence Yang – Project Manager

Kiewit Dufferin Midtown Partnership



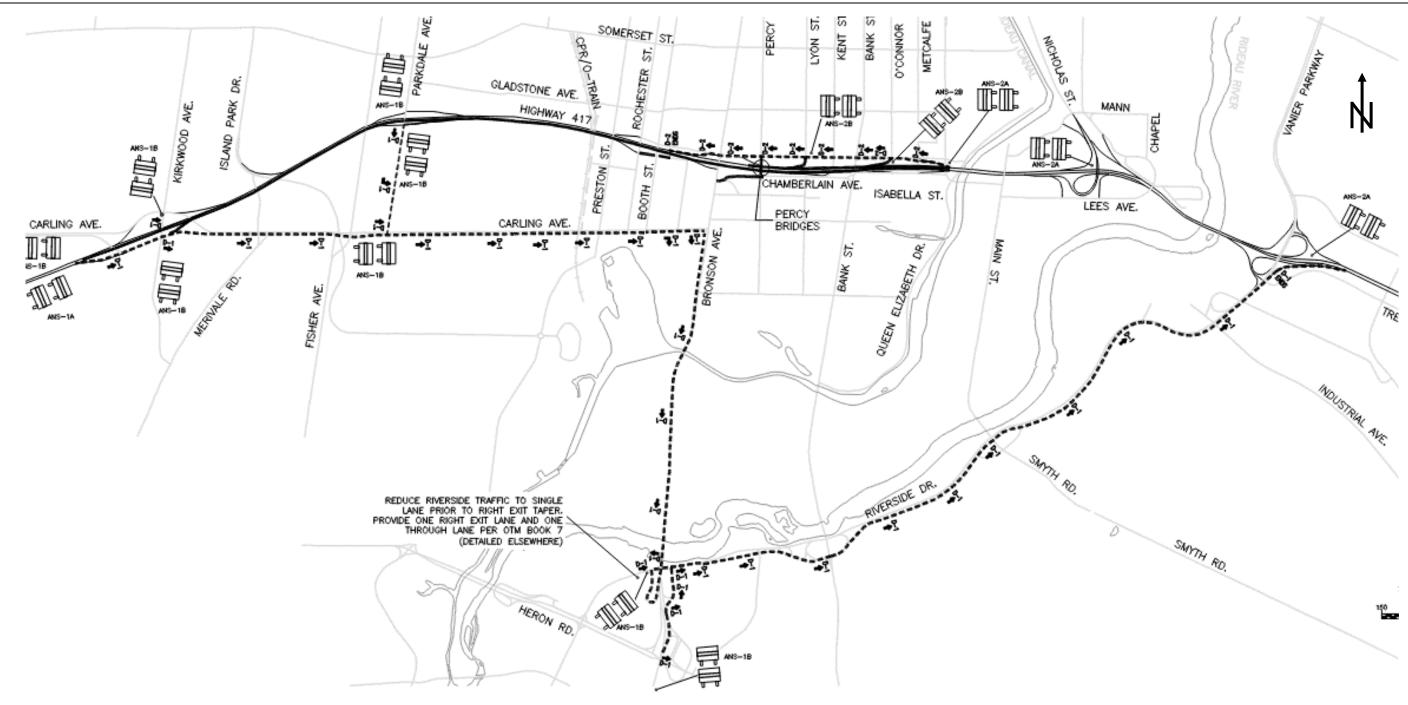


Figure 1 Highway 417 Eastbound and Westbound lanes Full Closure Detour Route



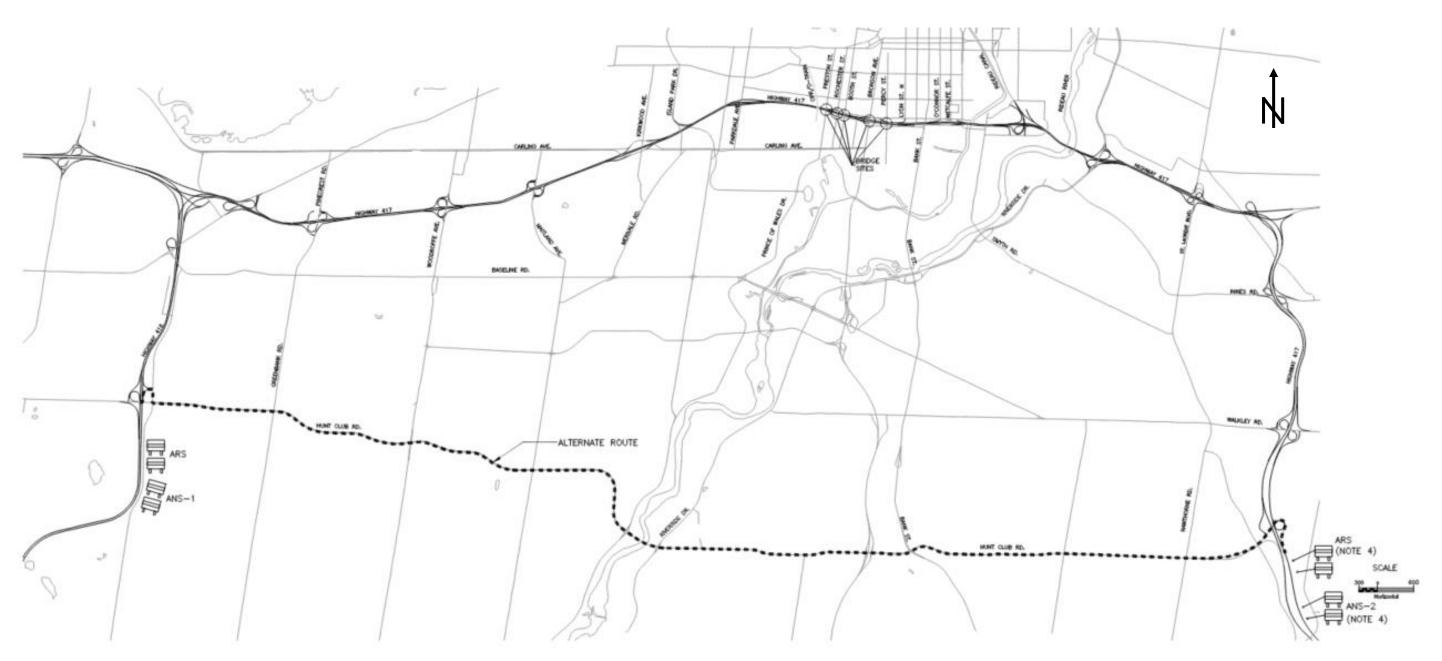


Figure 2 Highway 417 Eastbound and Westbound lanes Full Closure Alternate Detour Route

KIEWIT DUFFERIN MIDTOWN PARTNERSHIP HIGHWAY 417 FROM ISLAND PARK DRIVE TO KENT STREET MTO CONTRACT NO. GC 2020-4075



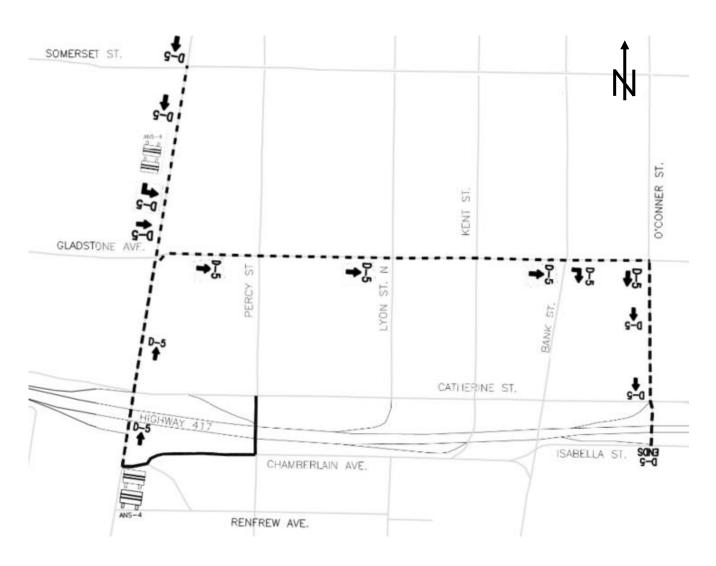


Figure 3 Chamberlain Ave. Closure between Bronson Ave. and Percy St.



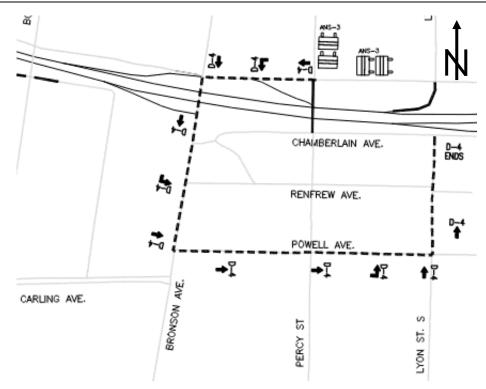


Figure 4 Percy St. Closure between Catherine Ave. and Chamberlain Ave. (Accessing Lyon Street)

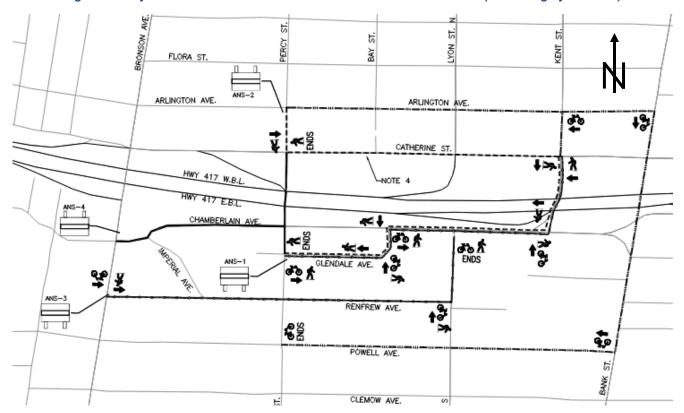


Figure 5 Chamberlain Ave. Closure between Percy St. and Bronson Ave. Detour Route (Pedestrians/Cyclist)